

Leeson Lane, Dublin 2.

Telephone: 01-678 3485/86.

Fax: 01-678 3493. email: info@mcib.ie

www.mcib.ie

The Marine Casualty Investigation Board was established on the 25th March, 2003 under the Merchant Shipping (Investigation of Marine Casualties) Act, 2000.

The copyright in the enclosed report remains with the Marine Casualty Investigation Board by virtue of section 35(5) of the Merchant Shipping (Investigation of Marine Casualties) Act, 2000. No person may produce, reproduce or transmit in any form or by any means this report or any part thereof without the express permission of the Marine Casualty Investigation Board. This report may be freely used for educational purposes.

REPORT OF INVESTIGATION
INTO THE SINKING OF THE
FISHING VESSEL
'LÉIM AN BHRADÁN'
ON 30th OCTOBER 2010

REPORT No. MCIB/193 (No.8 of 2011)



Report MCIB/193 published by The Marine Casualty Investigation Board Published 20th July 2011





CONTENTS

| | | PAGE |
|----|-------------------------------|------|
| 1. | SYNOPSIS | 4 |
| 2. | FACTUAL INFORMATION | 5 |
| 3. | EVENTS PRIOR TO THE INCIDENT | 7 |
| 4. | THE INCIDENT | 8 |
| 5. | EVENTS FOLLOWING THE INCIDENT | 10 |
| 6. | FINDINGS | 12 |
| 7. | CONCLUSIONS | 13 |
| 8. | RECOMMENDATIONS | 14 |
| 9. | APPENDICES | 15 |
| 10 | CODDESDONDENCE DECEIVED | 12 |

SYNOPSIS

1. SYNOPSIS

- 1.1 On the morning of Saturday 30th October 2010, the 33 m crabber 'Léim an Bhradán' put to sea from Porturlin, Ballina, Co. Mayo, Ireland, on a routine fishing trip to lift, empty and reset crab and lobster pots approximately 12 to 15 miles north of Porturlin. A canister-type 4 man liferaft was stored in a cradle on top of the wheelhouse. The vessel was manned by Skipper, John O'Donnell and Crew, Nathan Flannery, both young men but with many years of fishing experience between them. Having successfully hauled and re-shot one tow of pots, a second tow, in the process of being hauled, was partially aboard being emptied and re-baited prior to shooting. The vessel was lying beam on to the breeze and large swell and listing slightly to starboard due to the pots being hauled over that side when a large wave broke over the starboard guarter and flooded the working deck. This caused the vessel to list further to starboard allowing more water over the side and causing the stacked pots and boxes to shift. The vessel continued to list further, throwing both men into the water before capsizing and sinking rapidly.
- 1.2 The liferaft canister, which was not secured to the vessel, floated to the surface. Messrs. O'Donnell and Flannery managed to inflate the raft although to do so they found it necessary to cut the canister securing straps with a key. Both men managed to climb aboard.
- 1.3 Several hours later, the alarm was raised ashore when the 'Léim an Bhradán' had not returned to port. A rescue helicopter and lifeboat were tasked to the scene and the liferaft was located. Messrs. O'Donnell and Flannery were picked up and brought ashore by the lifeboat. There were no injuries or fatalities associated with this incident. All times are quoted as local time.

1



2. FACTUAL INFORMATION

2.1 Vessel particulars:

Vessel name: 'Léim an Bhradán'

Vessel description: Motor Fishing Vessel, partial deck

Construction: Timber, Carvel

Year built: 1975

Engine: Single engine, 44hp Ruston

LOA: 34' 7"

Beam: 10' 9"

Draught: Approx. 3'

Tonnage: 8.62 Gross, 7.66 Registered

Owner: Mr. Caden O'Donnell,

Ballina, Co. Mayo

Purchased February 2010.

Skipper: Mr. John O'Donnell,

Ballina, Co. Mayo

Crew: Mr. Nathan Flannery,

Ballina, Co. Mayo



Photograph of similar vessel, however, "Leim an Bhradán" had a transom stern, not a canoe stern as shown in the photo.

2.2 Equipment on board:

In wheelhouse: Sat Nav/GPS Plotter

Echo Sounder Fish Finder

Fixed VHF set x 2 equipped with GMDSS

Handheld VHF set

EPIRB (Emergency Position Indicating Radio Beacon)

On deck: Life ring

Radar reflector

Fixed navigation lights

Personal Flotation Devices (Lifejackets)

4 man Sea-Safe liferaft, model KHY - 4, manufactured to ISO

9650.1, stored in cradle on top of wheelhouse

2.3 Code of Practice Declaration of Compliance

A Code of Practice Declaration of Compliance for MFV 'Léim an Bhradán' was carried out on 23rd April 2010 and was valid until 5th February 2014. The vessel was restricted to A1 area of operation within 5 miles NW of Mayo.



3. EVENTS PRIOR TO THE INCIDENT

- 3.1 At 07.30 hrs. on Saturday 30th October 2010, the 'Léim an Bhradán' departed Porturlin, Co. Mayo on her way to haul, empty and re-shoot 6 tows of crab/lobster pots located approximately 12 to 13 nautical miles north of Porturlin. On board were Skipper John O'Donnell and Crew Nathan Flannery. It was also intended to move some of the tows of pots closer to shore for the winter months.
- 3.2 The wind at the time of departure was west-south-west, force 4 to 6, gusting 7, with isolated showers and good visibility. The sea state was slight inshore to rough offshore. The conditions were slowly improving; however the sea state remained rough offshore with wave heights in the region of 2.5 to 4 metres.
- 3.3 The boat was loaded with 8 or 10 boxes of bait and several empty fish boxes for the catch of crab.
- 3.4 The journey to the fishing grounds took 2 to 3 hours. As neither crew member was wearing a watch, exact times were not recorded. On arrival at the location of the pots, Messrs. O'Donnell and Flannery hauled the first tow of 50 pots and emptied them of crab before re-baiting the pots. This tow was then successfully shot. Approximately 5 to 6 boxes had been filled with crab, each box containing approximately 25 kg.
- 3.5 The 'Léim an Bhradán' then moved to the next tow of pots. The boat's engine was put into neutral and Mr. O'Donnell operated the pot hauler mounted on the starboard side abaft the wheelhouse. As the pots were brought aboard, the crabs were removed before they were re-baited by Mr. Flannery. The pots were laid out across the working deck and stacked up to 3 high as they were brought aboard.
- 3.6 The weather conditions had moderated significantly by this stage, however the sea state was still rough with a large swell running. Wave heights were still in the region of 2.5 to 4 metres reaching a maximum height of approximately 5 metres.

THE INCIDENT

4. THE INCIDENT

- 4.1 The 'Léim an Bhradán' was lying beam on to the wind and sea and listing somewhat to starboard due to the effect of the pot hauler pulling the heavy pots in over the side.
- 4.2 At approximately 13.00 to 13.45 hrs., a large wave (up to 5 metres in height) broke over the starboard quarter of the vessel and quickly flooded the working deck. This contributed to the vessel listing further and caused the pots and boxes to slide to the starboard side increasing the angle of list. The 'Léim an Bhradán' continued to list heavily to starboard, so much so that Messrs. O'Donnell and Flannery were thrown over the side into the sea. It is likely that the engine room and hold filled rapidly and negated any buoyancy in the vessel. She capsized and sank within approximately 5 minutes of taking on water from the wave, watched by Messrs. O'Donnell and Flannery from the water. There was no time to retrieve the EPIRB or handheld VHF set from the wheelhouse, or any of their other belongings (including mobile phones) or to activate the GMDSS.
- 4.3 The 'Léim an Bhradán' sank approximately 12 nautical miles north of Porturlin, Co. Mayo.
- 4.4 Mr. O'Donnell and Mr. Flannery were both wearing lifejackets when they entered the water.
- 4.5 As the 'Léim an Bhradán' sank below the waves, the liferaft canister, that had been stored in a cradle on top of the wheelhouse, floated to the surface along with a life ring.
- 4.6 Messrs. O'Donnell and Flannery swam to the liferaft canister and began attempts to deploy it. In order to inflate a liferaft, it is necessary to pull the inflate cord/painter sharply, which releases CO₂ gas stored in a pressurised cylinder into the raft, thus forcing open the canister and inflating the raft.
- 4.7 Mr. O'Donnell and Mr. Flannery each took it in turns to hold the canister whilst the other pulled on the painter in an attempt to operate the gas release mechanism. However, because there was nothing to brace against, the one pulling the painter was effectively 'towing' the liferaft canister and his companion through the water. After approximately 5 minutes, they finally succeeded in pulling the painter sufficiently to partially operate the gas release mechanism, which relies on the painter triggering a pin which opens the top of the CO₂ gas cylinder allowing the gas to escape into the raft. Unfortunately on this occasion, because Messrs. O'Donnell and Flannery could not give the painter the required sharp tug, the release mechanism only partially operated in that the pin opened the valve but did not withdraw as it is designed to do and effectively partially blocked the passage of the gas such that it seeped into the liferaft slowly instead of the usual rapid gush. This resulted in the slow inflation of the



- raft which was insufficient to cause the canister securing strap clips to fail as they are designed to do.
- 4.8 As the liferaft slowly inflated, the canister began to swell. Fearing that the securing straps on the canister would prevent the raft from fully inflating, Mr. Flannery found a key in his pocket and used it to cut through the thin nylon straps. This allowed the canister to fall away and the liferaft inflated fully, albeit more slowly than it was designed to due to the partially blocked valve. As soon as the liferaft was fully inflated, Messrs. O'Donnell and Flannery climbed aboard. They estimated the time to be approximately 14.00 hrs.

EVENTS FOLLOWING THE INCIDENT

5. EVENTS FOLLOWING THE INCIDENT

- 5.1 Once they had taken stock of their surroundings, Messrs. O'Donnell and Flannery opened the SOLAS B equipment pack stowed in the liferaft and set off a red parachute flare. Approximately 20 minutes later, they set off a second red parachute flare. Unfortunately, there were no other vessels in the area to see the flares. They estimated that they were drifting slowly in a north-easterly direction and could see the North Mayo coast.
- 5.2 The weather was improving and the sea state was moderating during the afternoon.
- 5.3 At approximately 15.00 hrs., Messrs. O'Donnell and Flannery spotted a Coast Guard helicopter on the landward side of their raft. They found an orange smoke signal in the SOLAS B equipment pack which they released; however, it was not spotted by the helicopter. It later transpired that the helicopter was the Sligo based Coast Guard helicopter on a training exercise.
- 5.4 In order to stay warm and active, Messrs. O'Donnell and Flannery assembled the paddles also included in the SOLAS B equipment pack and paddled the raft for a while in the general direction of the shore.
- 5.5 Darkness began to fall at approximately 17.30 hrs. Messrs. O'Donnell and Flannery donned the thermal protective aids (plastic suits -included in the equipment pack) to protect themselves from the cold. Between the two of them, Messrs. O'Donnell and Flannery kept a regular lookout through the door of the liferaft canopy; however, they saw no other vessel either close by or in the distance. They were still confident that when they did not return to port by approximately 23.00 hrs., the alarm would be raised and someone would start to look for them.
- 5.6 As the night wore on, they were joined by a pod of dolphins. They were glad of the company but unconcerned by their presence as they were no threat to them.
- 5.7 From approximately 18.00 hrs., Mr. Caden O'Donnell and other local fishermen ashore attempted to make contact with the 'Léim an Bhradán' by VHF radio and by mobile phone without success.
- 5.8 At approximately 23.00 hrs., a volunteer member of the Ballyglass lifeboat met Mr. Caden O'Donnell and they agreed that the 'Léim an Bhradán' was now well overdue.
- 5.9 At 23.35 hrs., MRSC Malin Coast Guard received a report that the 'Léim an Bhradán' was overdue and not contactable.

EVENTS FOLLOWING THE INCIDENT



- 5.10 At 23.47 hrs., MRSC Malin tasked Ballyglass lifeboat and at 23.54 hrs. tasked R118 rescue helicopter to search for the missing vessel.
- 5.11 At 01.36 hrs., R118 located the liferaft approximately 12 nautical miles north north east of Porturlin, Co. Mayo and guided the Ballyglass lifeboat to its location.
- 5.12 At 01.55 hrs., the Ballyglass lifeboat arrived at the liferaft and Messrs. O'Donnell and Flannery were transferred safely to the lifeboat. R118 returned to base.
- 5.13 At 03.15 hrs., the Ballyglass lifeboat returned to Ballyglass and put Mr. O'Donnell and Mr. Flannery ashore at the pier where they were met by Mr. Caden O'Donnell and members of their families from where they returned home. Neither Mr. O'Donnell nor Mr. Flannery were injured or required to be hospitalised.

FINDINGS

6. FINDINGS

- 6.1 The 'Léim an Bhradán' took on a large amount of water when the wave broke over the starboard quarter. Due to the relatively large open space of the working deck, even a small depth of water on the deck can have a significant effect on stability due to the free surface effect. There were two or three freeing ports along either side of the deck which may have been totally or partially blocked by the pots already on board or by the boxes containing crab already removed from the pots, thus restricting the flow of water off the deck.
- 6.2 When 'Léim an Bhradán' became swamped and listed heavily, the pots, stacked 3 high and the boxes of crab (containing approximately 150 kg in total), slid to the starboard side, further increasing the list and affecting stability.
- 6.3 The combination of the free surface effect of the water on deck, the shifting cargo and the list created by hauling the pots was sufficient to overcome the righting moment of the vessel and cause her to capsize.
- 6.4 Once she had capsized, 'Léim an Bhradán' sank very quickly as there was no inherent buoyancy.
- 6.5 The liferaft had been fully serviced on 13th September 2010 6 weeks prior to this incident by Swan Net-Gundry Ltd, Castletownbere, Co. Cork; approved liferaft service station for SOLAS and MED inflatable liferafts (as noted in Marine Notice No. 19 of 2010 issued by the Department of Transport). It was equipped with a SOLAS B equipment pack and had been placed aboard the 'Léim an Bhradán' on 15th September 2010.
- 6.6 The liferaft was not secured to the vessel, nor was the painter.
- 6.7 Had the liferaft been secured to the vessel or had Messrs. O'Donnell and Flannery been in a position to pull the painter with sufficient force, the liferaft inflation valve would have operated correctly and the raft would have inflated immediately and fully as it was designed to do.
- 6.8 Once on board the liferaft, Messrs. O'Donnell and Flannery acted correctly in the situation, however, the red parachute flares they released were effectively wasted as there were no other vessels in the vicinity to see them.
- 6.9 No formal arrangements existed whereby the crew of 'Léim an Bhradán' were expected to 'check in' with anyone ashore on a regular basis nor was a latest ETA for return to port set after which, had the vessel not made contact, the alarm would have been raised.
- 6.10 The vessel was equipped with an EPIRB, registered to the vessel; however, it was stored inside the wheelhouse. Thus when 'Léim an Bhradán' sank, it remained in the wheelhouse and provided no assistance as it failed to deploy.



7. CONCLUSIONS

- 7.1 The 'Léim an Bhradán' sank due to the combined effect of a large free surface of water on the deck and shifting cargo causing her to list heavily to starboard and capsize.
- 7.2 Had the liferaft been secured to the top of the wheelhouse with an approved hydrostatic release unit fitted with a weak link tether for the painter, it would have floated to the surface and automatically inflated allowing Messrs.

 O'Donnell and Flannery to board it immediately.
- 7.3 If the EPIRB had been mounted in a 'float free' bracket on the outside of the wheelhouse, it too would have floated to the surface and automatically activated when the vessel sank, thus alerting the Coast Guard to the incident and allowing them to pinpoint the location of the vessel immediately.
- 7.4 The 'Léim an Bhradán' was equipped with 2 fixed VHF sets in the wheelhouse one as backup in case of failure of the first one and a handheld VHF set for use around the boat, away from the wheelhouse. This was normally kept in its charging cradle in the wheelhouse when not in use, as was the case during this incident. Had either Mr. O'Donnell or Mr. Flannery kept this about their person whilst working on deck, they would have been in a position to call for help and to communicate with other vessels in the vicinity and with the rescue services.
- 7.5 Although the weather conditions were generally moderating throughout the day and night of this incident, the sea state remained rough with significant wave heights of 2.5 to 4 metres, reaching a maximum of approximately 5 metres.

RECOMMENDATIONS

8. RECOMMENDATIONS

The Board recommends that the Minister reviews the requirements of the Code of Practice for Fishing Vessels under 15m, with a view to establishing revised appropriate stability criteria, imposing an obligation to carry an appropriate liferaft at all times, and the installation of a float free, self - activating EPIRB.





9. LIST OF APPENDICES

| | | PAGE |
|------|---|------|
| 9.1 | Weather and Sea Conditions Report | 16 |
| 9.2 | Liferaft Inspection Certificate | 31 |
| 9.3 | Liferaft Inspection Check List | 32 |
| 9.4 | Liferaft Declaration of Conformity | 33 |
| 9.5 | Liferaft Pressure Test Certificate | 34 |
| 9.6 | Liferaft Service Log | 35 |
| 9.7 | Liferaft Gas Cylinder Hydraulic Test Certificate | 36 |
| 9.8 | Approved Liferaft Service Stations (Marine Notice No. 19 of 2010) | 37 |
| 9.9 | SOLAS B Equipment Pack List | 38 |
| 9.10 | Liferaft after deflation | 39 |
| 9.11 | Liferaft as picked up by Ballyglass Lifeboat | 40 |
| 9.12 | Location chart | 41 |



MET ÉIREANN

The Irish Meteorological Service

Glasnevin Hill, Dublin 9, Ireland.

Cnoc Ghlas Naion Baile Átha Cliath 9, Éire. Fax: +353-1-806 4247 www.met.ie

Tel: +353-1-806 4200 E-mail: met.eireann@met.ie

2/11/2010

WS 3018/2C_13863 Our Ref:

Your Ref. MCIB/193

Estimate of weather conditions in the sea area off the north Mayo Coast, between 0 hours on the 30th October to 2 hours on the 31st October 2010.

30/10/2010

00 to 06 hours

Winds: west-south-west Force 4 to 6, gusting Force 7

Weather: isolated showers

Visibility: good

Waves: Slight near-shore to Rough off-shore

06 to 12 hours

Winds: south-west Force 3 to 5, gusting Force 7

Weather: frequent showers

Visibility: good

Waves: Slight near-shore to Rough off-shore

12 - 18 hours

Winds: variable, mainly south-west at first Force 1 to 4, with a few stronger gusts

Weather: frequent showers

Visibility: good

Waves: Slight near-shore to Rough off-shore

......continued on the next page





MET ÉIREANN

The Irish Meteorological Service

Glasnevin Hill, Dublin 9, Ireland.

Cnoc Ghlas Naíon Baile Átha Cliath 9, Éire. Fax: +353-1-806 4247 www.met.ie

Tel: +353-1-806 4200 E-mail: met.circann@met.ie

.....continued

18 to 24 hours

Winds: variable in direction, Force 1 to 3

Weather: mostly dry Visibility: good

Waves: Slight near-shore to Rough off-shore

00hours to 2 hours 31/10/1020

Winds: variable, mainly north-easterly, Force 2 to 3

Weather: cloudy but dry

Visibility: good

Waves: Slight near-shore to Rough off-shore

Evelyn Murphy B.Sc. M.Sc. Meteorologist

Research & Applications Division

Met Éireann

Appendix 9.1 Weather and Sea Conditions Report.



MET ÉIREANN

The Irish Meteorological Service

Glasnevin Hill, Dublin 9, Ireland.

Cnoc Ghlas Naíon Tel: +353-1-806 4200 Baile Átha Cliath 9, Éire. Fax: +353-1-806 4247 www.met.ie

E-mail: met.eireann@met.ie

| year | month | day | hour | latitude | longitude | Direction (degrees from North) | Wind speed (knots) | Highest gust (knots) | Air Temperature (*C) | Sea Temp (*C) |
|------|-------|-----|------|----------|-----------|---|--------------------------|----------------------------|----------------------------|---------------------|
| 2010 | 10 | 30 | 0 | 55 | -10 | 260 | 20 | 28 | 11.5 | 12.4 |
| 2010 | 10 | 30 | 1 | 55 | -10 | 250 | 17 | 24 | 11.5 | 12.5 |
| 2010 | 10 | 30 | 2 | 55 | -10 | 250 | 19 | 28 | 11.5 | 12.5 |
| 2010 | 10 | 30 | 3 | 55 | -10 | 240 | 17 | 24 | 11.6 | 12.4 |
| 2010 | 10 | 30 | 4 | 55 | -10 | 240 | 18 | 24 | 11.7 | 12.4 |
| 2010 | 10 | 30 | 5 | 55 | -10 | 230 | 15 | 26 | 11.5 | 12.4 |
| 2010 | 10 | 30 | 6 | 55 | -10 | 230 | 17 | 25 | 11.5 | 12.4 |
| 2010 | 10 | 30 | 7 | 55 | -10 | 250 | 17 | 25 | 11.2 | 12.4 |
| 2010 | 10 | 30 | 8 | 55 | -10 | 260 | 13 | 27 | 10.3 | 12.4 |
| 2010 | 10 | 30. | 9 | 55 | -10 | 240 | 10 | 20 | 10.8 | 12.5 |
| 2010 | 10 | 30 | 10 | 55 | -10 | 220 | 12 | 18 | 11 | 12.5 |
| 2010 | 10 | 30 | 11 | 55 | -10 | 220 | 15 | 20 | 11.5 | 12.5 |
| 2010 | 10 | 30 | 12 | .55 | -10 | 220 | 13 | 18 | 11.3 | 12.5 |
| 2010 | 10 | 30 | 13 | 55 | -10 | 290 | 13 | 20 | 10.3 | 12.5 |
| 2010 | 10 | 30 | 14 | 55 | -10 | 240 | 10 | 18 | 11.1 | 12.6 |
| 2010 | 10 | 30 | 15 | 55 | -10 | 250 | 10 | 15 | 11.2 | 12.7 |
| 2010 | 10 | 30 | 16 | 55 | -10 | 250 | 8 | 15 | 11.5 | 12.7 |
| 2010 | 10 | 30 | 17 | 55 | -10 | 310 | 9 | 13 | 11.2 | 12.7 |
| 2010 | 10 | 30 | 18 | 55 | -10 | 280 | 7 | 11 | 11.4 | 12.7 |
| 2010 | 10 | 30 | 19 | 55 | -10 | 330 | 9 | 12 | 11.3 | 12.7 |
| 2010 | 10 | 30 | 20 | 55 | -10 | 320 | 6 | 11 | 11.3 | 12.7 |
| 2010 | 10 | 30 | 21 | 55 | -10 | 320 | 6 | 10 | 11.4 | 12.7 |
| 2010 | 10 | 30 | 22 | 55 | -10 | 20 | 6 | 11 | 11.4 | 12.6 |
| 2010 | 10 | 30 | 23 | 55 | -10 | 360 | 7 | 10 | 11.5 | 12.6 |
| 2010 | 10 | 31 | 0 | 55 | -10 | 340 | 7 | 12 | 11.5 | 12.6 |
| 2010 | 10 | 31 | 1 | 55 | -10 | 350 | 8 | 12 | 11.4 | 12.7 |
| 2010 | 10 | 31 | 2 | 55 | -10 | 10 | 9 | 15 | 11.3 | 12.6 |
| 2010 | 10 | 31 | 3 | 55 | -10 | 40 | 9 | 18 | 11 | 12.6 |



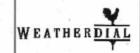


WeatherDial Fax Product Code 0021

General Forecasting Division

Fax: 1570 131 838

Sea Area Forecast



Sea Area Forecast until 1800 Saturday 30 October 2010 Issued at 1800 Friday 29 October 2010

- 1. Gale warning: NIL Small craft warning: NIL
- Meteorological situation at 1500: A wave depression in the Irish Sea is moving away northeastwards. An unstable southwest airflow is developing over Ireland. A frontal trough will approach southern coasts during Saturday evening.
- 3. Forecast for coasts from: Wicklow Head to Roches Point to Loop Head

Wind: Southwest force 4 to 5. Gradually backing south force 3 or 4 during tonight. Further backing easterly tomorrow and increasing force 5 to 7 by evening.

Weather: Occasional showers. More persistent rain later tomorrow

Visibility: Moderate locally poor in rain or showers, otherwise good

Forecast for coasts from: Loop Head to Erris Head to Fair Head

Wind: Southwest or west force 4 or 5. Gradually decreasing force 2 to 4 and becoming variable Saturday afternoon

Weather: Occasional showers

Visibility: Good apart from showers

Forecast for coasts from: Fair Head to Carlingford Lough to Wicklow Head and the Irish Sea

Wind: Southwest or west force 4 or 5, but up to force 7 at first in the Irish Sea. Gradually decreasing overnight force 3 or 4 and backing southwest to south towards morning. Further backing southeast during Saturday and increasing force 4 to 5 by evening.

Weather: Rain clearing eastwards this evening. Scattered showers following from west

Visibility: Moderate in rain, otherwise good.

- 3a. Warning of heavy swell: Nil
- 4. Outlook for a further 24 hours until 1800 Sunday 31 October 2010: Fresh to strong winds for a time, southeast in direction on the Leinster coasts and northeast to north on the Munster and Connacht coasts. Mostly light variable winds on the Ulster coasts. Light to moderate north or northeast winds will later become established on all coasts. Unsettled with rain or showers.



WeatherDial Fax Product Code 0021

General Forecasting Division

Fax: 1570 131 838

Sea Area Forecast



Sea Area Forecast until 2400 Saturday 30 October 2010 Issued at 2400 Friday 29 October 2010

- 1. Gale warning: In operation Small craft warning: In operation
- Meteorological situation at 2100: An unstable, westerly airflow covers Ireland. It will gradually back southerly overnight and on Saturday as a depression approaches from the southwest
- 3. Forecast for coasts from Slyne Head to Malin Head to Howth Head and for the north Irish Sea:

Wind: Southwest force 4 or 5 and reaching force 6 on the Irish Sea at first, backing south to southwest force 3 or 4 overnight, gradually backing south to southeast force 2 or 3 in the evening becoming southeast to east in the early night

Forecast for coasts from Howth Head to Roches Pt to Slyne Head and for the south Irish Sea:

Wind: southwest force 4 or 5 and, backing southerly overnight, backing south to southeast by noon and backing east to southeast force 4 to 6 by evening, then increasing easterly force 6 to gale force 8.

Weather for all sea areas: Scattered showers on west and north coasts overnight. Fair on Saturday. Rain spreading northwards on Saturday night

Visibility for all sea areas: Mostly good, decreasing moderate or poor as rain spreads northwards on Saturday night

- 3a. Warning of heavy swell: Nil
- 4. Outlook for a further 24 hours until 2400 Sunday 31 October 2010: Fresh to strong east to northeast winds gradually decreasing light to moderate northerly. Rain in all areas, gradually clearing on Sunday evening



Warning of heavy Atlantic swell: NIL

Text of Gale Warning

Easterly winds will occasionally reach gale force on Saturday evening and early on Saturday night on coasts from Carnsore Pt to Roches Pt to Valentia

Text of Small Craft Warning

East to southeast winds, becoming east to northeast will reach force 6 or higher on Saturday evening on coasts from Wicklow Head to Roches Pt to Slyne Head.

Also See Gale Warning

| Coastal Reports | at 11 PM Friday 29 October 2010 |
|----------------------------|--|
| Malin Head Automatic | West, 16 Knots, Gust 27 Knots, RAIN SHOWER, 7 Miles, 983, Rising |
| Buoy M5 | West-Southwest, 22 Knots, The visibility at Tuskar Lighthouse is Greater than 10 Miles, 991, Rising slowly |
| Roche's Pt (Automatic) | West-Southwest, 14 Knots, Fair, Greater than 10 Miles, 990, Rising slowly |
| Valentia | South, 05 Knots, Cloudy, 13 Miles, 990, Rising slowly |
| Belmullet | West, 09 Knots, Fine, 12 Miles, 986, Rising slowly |
| Dublin Airport | Southwest, 11 Knots, Fair, 16 Miles, 988, Rising slowly |
| Buoy M1 53° 8'N, 11° 12'W | NOT AVAILABLE, |
| Buoy M2 53° 29'N, 5° 26'W | West-Southwest, 19 Knots, WAVE HT 2 m, 988, Rising slowly |
| Buoy M3 51° 13'N, 10° 33'W | West-Southwest, 21 Knots, Gust 33 Knots, WAVE HT 04.1 m, 991, Steady |
| Buoy M4 55° 0'N 10° 0'W | West, 19 Knots, WAVE HT NOT AVAILABLE m, 984, Rising slowly |
| Buoy M5 51° 41'N 6° 42'W | West-Southwest, 22 Knots, WAVE HT 03.7 m, 991, Rising slowly |
| Buoy M6 53° 4'N 15° 56'W | West, NOT AVAILABLE Knots, WAVE HT 02.9 m, 987, Falling slowly |

Disclaimer: buoy locations are approximate and are not for navigational purposes

| Sea Crossings | State of sea until 2400 Sunday 31 October 2010 | |
|------------------------|--|--|
| Dublin - Holyhead | Rough decreasing slight to moderate | |
| Rosslare - South Wales | Rough decreasing to moderate | |
| Cork - South Wales | Moderate or rough | |
| Rosslare - France | Mostly rough | |
| Cork - France | Mostly rough | |

Next update before 0700 Saturday 30 October 2010 A detailed forecast may be obtained by dialling *Weatherdial* on 1550 123 855. Calls cost € 0.95 per minute (Incl. VAT).

©2010 Copyright All Rights Reserved. Met Éireann (Department of the Environment, Heritage and Local Government)



WeatherDial Fax Product Code 0021

General Forecasting Division

Fax: 1570 131 838

Sea Area Forecast



Sea Area Forecast until 0600 Sunday 31 October 2010 Issued at 0600 Saturday 30 October 2010

- 1. Gale warning: In operation Small craft warning: In operation
- Meteorological situation at 0300: An unstable southwesterly airflow covers Ireland. A depression of 980
 hPa west southwest of Ireland approaches and will be positioned to the south of the country tonight.
- 3. Forecast for coasts from Wicklow Head to Roches Pt to Loop Head:

Wind: Southwest force 3 or 4, gradually backing south to southeast today, backing east to southeast force 5 to 7 this evening and increasing east to northeast force 6 to gale force 8 early tonight, becoming northeast force 5 to 7 overnight

Forecast for coasts from Loop Head to Erris Head to Malin Head:

Wind: Southwest force 3 or 4, becoming south to southwest today, becoming north to northwest early tonight and becoming north to northeast overnight

Forecast for coasts from Malin Head to Carlingford Lough to Wicklow Head and for the Irish Sea:

Wind: Southwest force 3 or 4, gradually backing south to southeast today, backing east to southeast force 3 to 5 this evening, becoming east to northeast force 3 or 4 overnight

Weather for all sea areas: Scattered showers on south, west and north coasts today, rain spreading from the south tonight

Visibility for all sea areas: Mostly good, but moderate in showers and decreasing moderate to poor in rain tonight

- 3a. Warning of heavy swell: Nil
- 4. Outlook for a further 24 hours until 0600 Monday 01 November 2010: Fresh to strong east to northeast winds gradually decreasing light to moderate northerly and later backing south to southwest on western coasts. Rain in all areas, gradually clearing on Sunday evening



Warning of heavy Atlantic swell: NIL

Text of Gale Warning

East to northeast winds will occasionally reach gale force for a time tonight on coasts from Hook Head to Roches Pt to Valentia

Text of Small Craft Warning

East to southeast winds, later becoming east to northeast will reach force 6 or higher tonight on coasts from Wicklow Head to Roches Pt to Loop Head.

Also See Gale Warning

| Coastal Reports | at 5 AM Saturday 30 October 2010 |
|----------------------------|--|
| Malin Head Automatic | South-Southwest, 15 Knots, Fair, 10 Miles, 985, Rising slowly |
| Buoy M5 | Southwest, 15 Knots, Gust 26 Knots, The visibility at Tuskar Lighthouse is Greater than 10 Miles, 992, Steady |
| Roche's Pt (Automatic) | West-Southwest, 07 Knots, Fair, Greater than 10 Miles, 991, Steady |
| Valentia | South, 05 Knots, Fair, 13 Miles, 989, Falling slowly |
| Belmullet | Southwest, 05 Knots, Fine, 12 Miles, 987, Steady |
| Dublin Airport | South-Southwest, 06 Knots, Fine, 16 Miles, 990, Rising slowly |
| Buoy M1 53° 8'N, 11° 12'W | , NOT AVAILABLE, |
| Buoy M2 53° 29'N, 5° 26'W | West-Southwest, 13 Knots, WAVE HT 1.6 m, 990, NOT AVAILABLE |
| Buoy M3 51° 13'N, 10° 33'W | Southwest, 12 Knots, WAVE HT 03.7 m, 990, Falling slowly |
| Buoy M4 55° 0'N 10° 0'W | West-Southwest, 18 Knots, WAVE HT NOT AVAILABLE m, 985, Steady |
| Buoy M5 51° 41'N 6° 42'W | Southwest, 15 Knots, Gust 26 Knots, WAVE HT 03.3 m, 992, Steady |
| Buoy M6 53° 4'N 15° 56'W | West-Southwest, NOT AVAILABLE Knots, WAVE HT 03.3 m, 985, Falling slowly |

Disclaimer: buoy locations are approximate and are not for navigational purposes

| Sea Crossings | State of sea until 0600 Monday 01 November 2010 | |
|------------------------|---|--|
| Dublin - Holyhead | Rough decreasing slight to moderate | |
| Rosslare - South Wales | Rough decreasing to moderate | |
| Cork - South Wales | Moderate or rough | |
| Rosslare - France | Mostly rough | |
| Cork - France | Mostly rough | |

Next update before 1300 Saturday, 30 October 2010 A detailed forecast may be obtained by dialling *Weatherdial* on 1550 123 855. Calls cost € 0.95 per minute (Incl. VAT).

©2010 Copyright All Rights Reserved. Met Éireann (Department of the Environment, Heritage and Local Government)



WeatherDial Fax Product Code 0021

General Forecasting Division

Fax: 1570 131 838

Sea Area Forecast



Sea Area Forecast until 1200 Sunday 31 October 2010 Issued at 1200 Saturday 30 October 2010

- Gale warning: NIL
 Small craft warning: In operation
- Meteorological situation at 0900: An unstable southwesterly airflow covers Ireland. A depression of 980 hPa southwest of Ireland approaches and will track south of the country tonight.
- 3. Forecast for coasts from Wicklow Head to Roches Point to Valentia:

Wind: South to southeast force 4 to 5, backing east to northeast force 5 or 6, occasionally 7 overnight. Becoming northerly force 5 to 7 tomorrow morning.

Forecast for coasts from Valentia to Erris Head to Malin Head:

Wind: South to southwest force 3 to 5, becoming northerly overnight.

Forecast for coasts from Malin Head to Carlingford Lough to Wicklow Head and for the Irish Sea:

Wind: Southerly force 3 to 5, backing east to southeast overnight, becoming east to northeast tomorrow morning.

Weather for all sea areas: Scattered, rain spreading from the south tonight.

Visibility for all sea areas: Mostly good, but moderate in showers and decreasing moderate to poor in min tonight.

- 3a. Warning of heavy swell: Nil
- 4. Outlook for a further 24 hours until 1200 Monday 01 November 2010: Fresh to strong north to northwast winds decreasing moderate north to northwest. Backing south to southwest on western coasts and increasing fresh to strong later. Rain on south and east coasts clearing. Rain along the west coast later.



Warning of heavy Atlantic swell: NIL

Text of Gale Warning NIL

Text of Small Craft Warning

1. East to northeast winds will reach force 6 or occasionally force 7 tonight on coasts from Carnsore Point to Roaches Point to Valentia.

And

Northerly winds will reach force 6 or occasionally force 7 tomorrow morning from Hook Head to Roaches Point to Valentia.

| Coastal Reports | at 12 Noon Saturday 30 October 2010 |
|----------------------------|--|
| Malin Head Automatic | South-Southwest, 15 Knots, Fair, 11 Miles, 988, Rising slowly |
| Buoy M5 | South, 16 Knots, The visibility at Tuskar Lighthouse is Greater than 10 Miles, 992, Steady |
| Roche's Pt (Automatic) | South-Southeast, 14 Knots, Fair, Greater than 10 Miles, 990, Falling slowly |
| Valentia | Southeast, 7 Knots, Cloudy, 18 Miles, 989, Steady |
| Belmullet | South, 8 Knots, Recent rain shower, 16 Miles, 988, Rising slowly |
| Dublin Airport | Southwest, 10 Knots, Cloudy, 37 Miles, 991, Rising slowly |
| Buoy M1 53° 8'N, 11° 12'W | NOT AVAILABLE, |
| Buoy M2 53° 29'N, 5° 26'W | South-Southwest, 11 Knots, WAVE HT 1.1 m, 992, Rising slowly |
| Buoy M3 51° 13'N, 10° 33'W | South-Southeast, 15 Knots, WAVE HT 2.8 m, 987, Falling slowly |
| Buoy M4 55° 0'N 10° 0'W | Southwest, 15 Knots, WAVE HT NOT AVAILABLE m, 987, Rising slowly |
| Buoy M5 51° 41'N 6° 42'W | South, 16 Knots, WAVE HT 2.3 m, 992, Steady |
| Buoy M6 53° 4'N 15° 56'W | Northeast, NOT AVAILABLE Knots, WAVE HT 2.6 m, 986, Rising slowly |

Disclaimer: buoy locations are approximate and are not for navigational purposes

| Sea Crossings | State of sea until 1200 Monday 01 November 2010 | |
|------------------------|---|---|
| Dublin - Holyhead | Moderate, decreasing slight | |
| Rosslare - South Wales | Moderate. | |
| Cork - South Wales | Moderate to rough | |
| Rosslare - France | Mostly rough | |
| Cork - France | Mostly rough | L |

Next update before 1900 Saturday, 30 October 2010
A detailed forecast may be obtained by dialling *Weatherdial* on 1550 123 855.
Calls cost € 0.95 per minute (Incl. VAT).

©2010 Copyright All Rights Reserved. Met Éireann (Department of the Environment, Heritage and Local Government)



WeatherDial Fax Product Code 0021

General Forecasting Division

Fax: 1570 131 838

Sea Area Forecast



Sea Area Forecast until 1800 Sunday 31 October 2010 Issued at 1700 Saturday 30 October 2010

- 1. Gale warning: NIL Small craft warning: In operation
- Meteorological situation at 1500: An active frontal trough is approaching from the south and will become slow moving over Munster and Leinster later tonight and for much of tomorrow.
- 3. Forecast for coasts from Wicklow Head to Roches Point to Loop Head:

Wind: Southeast to east force 4 to 5. Backing east to northeast force 5 to 7 tonight and gradually backing northeast to north tomorrow.

Weather: Persistent and occasionally heavy rain spreading from south this evening. Risk of isolated thunderstorms

Visibility Becoming moderate to poor.

Forecast for coasts from Loop Head to Erris Head to Malin Head:

Wind: Variable force 2 to 4 becoming northerly force 3 or 4. Weather: A few scattered showers

Visibility Mostly good

Forecast for coasts from Malin Head to Carlingford Lough to Wicklow Head and for the Irish Sea:

Wind: Southerly force 3 or 4, backing southeast to east overnight, force 3 to 5 and gradually backing northeast to north during tomorrow.

Weather: Scattered thundery showers in Irish Sea. More persistent rain spreading from south this evening. Visibility Becoming moderate occasionally poor.

- 3a. Warning of heavy swell: Nil
- 4. Outlook for a further 24 hours until 1800 Monday 01 November 2010: Winds decreasing light or moderate variable for a time before becoming strong to gale southwest to south. Becoming fair for a time, but rain, mist and fog spreading later from the west.



| Warning of heav | Atlantic swell: NIL |
|-----------------|---------------------|
|-----------------|---------------------|

| Text of Gale Warning | |
|----------------------|--|
| NIL | |

Text of Small Craft Warning

East to northeast winds will reach force 6 or 7 tonight on coasts from Wicklow Head to Roches Point to Valentia.

| Coastal Reports | at 4 PM Saturday 30 October 2010 |
|----------------------------|--|
| Malin Head Automatic | South-Southwest, 12 Knots, Fair, 18 Miles, 989, Steady |
| Buoy M5 | South, 15 Knots, The visibility at Tuskar Lighthouse is Greater than 10 Miles, 991, Falling slowly |
| Roche's Pt (Automatic) | Southeast, 11 Knots, Cloudy, Greater than 10 Miles, 989, Falling slowly |
| Valentia | East-Southeast, 05 Knots, Cloudy, 21 Miles, 987, Falling slowly |
| Belmullet | Southwest, 06 Knots, Recent rain shower, 26 Miles, 989, Rising slowly |
| Dublin Airport | Southwest, 05 Knots, Cloudy, 37 Miles, 991, Steady |
| Buoy M1 53° 8'N, 11° 12'W | NOT AVAILABLE, |
| Buoy M2 53° 29'N, 5° 26'W | South-Southwest, 13 Knots, WAVE HT 1.3 m, 992, Steady |
| Buoy M3 51° 13'N, 10° 33'W | East-Southeast, 15 Knots, WAVE HT 03.0 m, 986, Falling slowly |
| Buoy M4 55° 0'N 10° 0'W | West-Southwest, 10 Knots, WAVE HT NOT AVAILABLE m, 989, Rising slowly |
| Buoy M5 51° 41'N 6° 42'W | South, 15 Knots, WAVE HT 02.1 m, 991, Falling slowly |
| Buoy M6 53° 4'N 15° 56'W | North-Northeast, NOT AVAILABLE Knots, WAVE HT 03.1 m, 989, Rising slowly |

Disclaimer: buoy locations are approximate and are not for navigational purposes

| Sea Crossings | State of sea until 1800 Monday 01 November 2010 | |
|------------------------|---|--|
| Dublin - Holyhead | Slight locally moderate | |
| Rosslare - South Wales | Moderate. | |
| Cork - South Wales | Moderate to rough | |
| Rosslare - France | Mostly rough | |
| Cork - France | Mostly rough | |

Next update before 0100 Sunday, 31 October 2010
A detailed forecast may be obtained by dialling *Weatherdial* on 1550 123 855.
Calls cost € 0.95 per minute (Incl. VAT).

©2010 Copyright All Rights Reserved, Met Éireann (Department of the Environment, Heritage and Local Government)



WeatherDial Fax Product Code 0021

General Forecasting Division

Fax: 1570 131 838

Sea Area Forecast



Sea Area Forecast until 2400 Sunday 31 October 2010 Issued at 2400 Saturday 30 October 2010

- Gale warning: Nil. Small craft warning: in operation; issued 2300/30-10-2010.
- Meteorological situation at 2100: A depression of 980 hPa, centred 200 miles south of Mizen Head, is drifting towards northwest France; frontal troughs associated with the depression are moving in to southern and eastern areas of Ireland where they will become slow-moving during Sunday.
- 3. Forecast for coasts from Howth Head to Roche's Point to Slyne Head and the Irish Sea south of Anglesey:-

Wind: East to northeast force 4 to 6, strongest in the south; increasing force 7 at times between Wicklow Head and Valentia Sunday forenoon; later backing northeast to north force 4 to 6.

Weather: Rain becoming widespread tonight and turning heavy locally in the south and east, with fog patches there also; rain dying out later Sunday.

Visibility: Good, becoming moderate to poor in rain and fog.

Forecast for coasts from Slyne Head to Malin Head to Howth Head and the Irish Sea north of Angksey

Wind: Variable force 3 or less; becoming northeast force 2 to 4 Sunday forenoon and later backing north.

Weather: Showers or longer spells of rain in the Irish Sea and later on eastern coasts; elsewhere mainly fair.

Visibility: Good, occasionally moderate in showers or rain.

- 3a. Warning of heavy swell: Nil.
- 4. Outlook for a further 24 hours until 2400 Monday 01 November 2010: Light to moderate, northerly winds soon backing south and increasing strong to gale force later Monday; becoming generally fair for a ime but rain will spread from the Atlantic during Monday.



Appendix

| Force | Description | Sp knots | eed" km/hr | | ave height" etres) |
|-------|-----------------|-------------|---------------|--|-----------------------|
| 0 | Calm | <1 | <1 | Sea like mirror | - |
| 1 | Light air | 1-3 | 1-5 | Ripples | 0.1 (0.1) |
| 2 | Light breeze | 4-6 | 6-11 | Small wavelets | 0.2 (0.3 |
| 3 | Gentle breeze | 7-10 | 12-19 | Large wavelets, crests begin to break | 0.6(1) |
| 4 | Moderate breeze | 11-16 | 20-28 | Small waves becoming longer, frequent white horses | 1 (1.5) |
| 5 | Fresh breeze | 17-21 | 29-38 | Moderate waves, many white horses, chance of spray | 2 (2.5) |
| 6 | Strong breeze | 22-27 | 39-49 | Large waves, white foam crests, probably some spray | 3 (4) |
| 7 | Near gale | 28-33 | 50-61 | Sea heaps up, streaks of white foam | 4 (5.5) |
| 8 | Gale | 34-40 | 62-74 | Moderately high waves of greater length | 5.5 (7.5) |
| 9 | Strong gale | 41-47 | 75-88 | High waves, dense streaks of foam, | |
| | day 11. | 5.5 | | spray may reduce visibility | 7 (10) |
| 10 | Storm | 48-55 | 89-102 | Very high waves, long overhanging crests, | |
| | A Province of | | | visibility affected | 9 (12.5) |
| 11 | Violent storm | 56-63 | 103-117 | Exceptionally high waves, long white loam patches | |
| | | | | cover sea | 11.5 (16 |
| 12 | Hurricane | 64+ | 117 & over | Air filled with foam and spray, sea completely white | 14 (-) |

Wave Heights / State of Sea

The wave height is the vertical distance between the crest and the preceding or following trough. The table below gives a description of the wave system associated with a range of significant wave heights.

| Sea State (Descriptive) | Significant Wave height in meters |
|----------------------------|-----------------------------------|
| Calm | 0 - 0.1 |
| Smooth(Wavelets) | 0.1 - 0.5 |
| Slight | 0.5 – 1.25 |
| Moderate | 1.25 – 2.5 |
| Rough | 2.5 – 4 |
| Very rough | 4-6 |
| High | 6-9 |
| Very high | 9 – 14 |
| Phenomenal | Over 14 |


Individual waves in the wave train will have heights in excess of the significant height. The highest wave of all will have a height about twice the significant height.

Visibility

Descriptions of visibility mean the following:

| Visibility (Descriptive) | Visibility in nautical miles (kilometres) |
|-----------------------------|---|
| Good | More than 5 nm (> 9 km) |
| Moderate | 2 – 5 nm (4 – 9 km) |
| Poor | 0.5 – 2 nm (1 – 4 km) |
| Fog | Less than 0.5 nm (< 1km) |

Appendix 9.1 Weather and Sea Conditions Report.





Appendix 9.2 Liferaft Inspection Certificate.

| | | | IFE | |
|--|------------------------------------|----------------------------------|-----------------------------|--|
| | | - | | |
| | | Authorized Service Sta | ition | |
| | CERTIFIC | CATE OF RE-II | NSPECTION | |
| This is certify that t | he liferafi detailed below | has been surveyed,controlled | and tested in compliance wi | th requirements from |
| | | facturer and in accordance wit | | |
| - | | Inflatable Lifer | aft Rapport N | 40007 |
| Identification : | Type: | Capacity: | Serial Nº | Date of manufacture |
| 1 sections and 1 | RHY -6 | Supposed . | 0041 | 05/2005 |
| | Fabric type : | Length of painter : | | Max stowage beight : |
| | MI | m/inside | m/outside | 6 m |
| Cylinders: | Serial Nº | Contents CO2 | Contents N2 | Latest hyd .test |
| | 151429 | 1500 | 0.15 Hz | 02/2010 |
| | | | | |
| | | | | |
| | | | | 1 1 1 1 1 1 |
| Equipment | Unit | Туре | Senal N | Expire date |
| | Emergency pack | 15 | | |
| | EPIRB: | | | |
| | Radar reflector | | | |
| | First aid kit | Deug I | V 21/22 | 200 Factorial |
| | - | CATAL. | | 06/2011 |
| Tests: | Yes/No NO | Yes No | Floor seam test | Yes/No ~ 2 |
| | Latest text* | Latest test* | Latest test* : | Latest test*: |
| Taylor and the same of the sam | | | | Level to the level |
| Verification: | Dute of inspection: | Service station name and | | Date issued to ship: |
| | | | 1.0-15/19/2 | 112/1/11/11 |
| | National Marine Authority ID N° | Remarks / modification : | GAT THERE | |
| | National Control | | | |
| This inflatable lif | eraft requires servicing 12 | month from the latest inspection | date in accordance with the | SOLAS regulation . |
| Flagstate of ship: | | | | |
| IMO: | | | | |
| Shipowner | | | | |
| International call signal | | | | |
| Name of ship : | | | For authorized servi- | cing station (printed) |
| | | | | |
| | | | | nature NETIC |
| | | | Mr | Coul Table |
| | | Sea-Safe - Servicing station | Shipping inspection | |

Appendix 9.3 Liferaft Inspection Check List.

| Main Buoyancy | | V | Standard Equipment | V | Date |
|---------------------|-----------------------|------------|------------------------------|---------------|------------|
| Buoyancy Upper | | 1 | Knife | V | |
| Buoyancy Lower | | 1 | Rescue Line & Quoit | i/ | |
| Arches | | V | Sea Anchor | 1 | |
| Lifelines Outer | | 1 | Paddles | | |
| Handlings Inner | | 1 | Solas Tape | 1 | |
| Towing Patch | | 1 | Solas Tape | | |
| Ramp | - | - | Emergency Equipment | | |
| Boarding Webbing | - | - | Radar Reflector | | |
| Boarding webbing | 3 | - | | - | |
| | | | Type | 1200 | |
| Canopy | | - | Serial No. | | m / // m 1 |
| Outer Canopy | | 1 | First Aid Pack | | 06/2011 |
| Inner Canopy | | 1 | Туре | | CAT. C |
| Rainwater Collector | | Serial No. | / | 11940 | |
| Entrances | | / | Sponges | / | |
| Tie Tapes | | 4 | Baler | :/ | |
| Observation Ports | | / | Bellows | 1/ | |
| | | | Repair Kit | ~ | |
| Floor | | / | Fishing Kit | | |
| Inner Floor | | | Water | | |
| Outer Floor | | 1 | Heliograph | ~ | |
| Water Pockets | Water Pockets | | Rockets | 1/ | 05/2012 |
| CO2 Cylinder Pocket | | 1 | Flares | ~ | 06/2012 |
| Righting Strap | | | Smoke Float | | 05/2012 |
| Emergency Pack S | Emergency Pack Straps | | Anti Sea Sickness Tablets 24 | ~ | 06/2012 |
| | | | Rations | | |
| Inflation Equipme | ent | / | Torch | ~ | |
| CO2 Cylinders | £ | 1 | Batteries | 1 | |
| Ser. No. | 191437 | | Bulbs (Torch) | | |
| Weight | 7.57 | 2/ | Can Opener | | |
| Cont. CO2 Kgs | 1-5 | | Instruction Book | 1 | |
| Cont. N2 Kgs | 0.15 | | Drinking Vessel | | |
| Latest Hyd. Test | 08/201 | 0 | Whistle | 1 | |
| Ser. No. | 75/-76 | | T.P.A. | 1 | |
| Weight | | | Scissors | | |
| Cont. CO2 Kgs | | / | Sea Cells Exp. Date | ~ | |
| Cont. N2 Kgs | / | // | Bulbs & Housing | / | |
| Latest Hyd. Test | | / | | | |
| Operating Heads | | 1 | Container | | |
| Valve Inlets | | 1 | Outer Shell | | |
| Top Up Valves | | 1 | Labels | | |
| Deflate Screws | | 1 | Drain Holes | | |
| Relief Valve Bunge | 3 | 1 | Fill Out Id. Card | | |
| Painter Line | | - | All Valves Tight | | |
| ramiter time | | - | P V R Bungs Out | | |
| Test | | 0-1 | Dust Caps On & Tools Out | | |
| Test . | | اعت | Dust Caps Off & 100is Out | | |

Y 3 L GAS RAFILL

DIAPHRAFIN

CARLE

24 SRA SICK

RAN



Appendix 9.4 Liferaft Declaration of Conformity.

| was to the the |
|--|
| |
| · · · · · · · · · · · · · · · · · · · |
| |
| EC Declaration of Conformity to Test Certificate |
| issued in accordance with the |
| 2003 PrISO9650-1 |
| |
| [Manufacturer's or Importer's name and address] |
| Shanghai Youlong Rubber Products Company |
| Xinchun Cun, Huanglou Town, Pudong New Arca |
| Shanghai, 201205, P.R. China |
| Nautic Service Sauvetage |
| |
| declares that the procedure detailed below conforms to type as described in the EC test certificate Certificate No. 83041 SHA |
| (ID No. 0801) and the product detailed below conforms to test certificate as described |
| (10 No. 3001) and the product detailed below comornis to lest certificate as described |
| |
| al de la companya de |
| [Product description] inflatable Life rafts |
| [Product type] KHY inflatable Life raft EQUIPMENT: PACK (KHY- 4) |
| |
| [Serial or batch No.] 0041 |
| [Serial or batch No.] 0041 |
| [Serial or batch No.] |
| Conforms to the following standard(s), regulation(s) and resolution(s): |
| Conforms to the following standard(s), regulation(s) and resolution(s): [Titles and/or number of the normative document(s)] |
| Conforms to the following standard(s), regulation(s) and resolution(s): [Titles and/or number of the normative document(s)] |
| Conforms to the following standard(s), regulation(s) and resolution(s): [Titles and/or number of the normative document(s)] Specified standards: 2003 PrISO9650-1 |
| Conforms to the following standard(s), regulation(s) and resolution(s): [Titles and/or number of the normative document(s)] Specified standards: 2003 PrISO9650-1 Shanghai |
| Conforms to the following standard(s), regulation(s) and resolution(s): [Titles and/or number of the normative document(s)] Specified standards: 2003 PrISO9650-1 Shanghai MAI 2003 (Place and date) |
| Conforms to the following standard(s), regulation(s) and resolution(s): [Titles and/or number of the normative document(s)] Specified standards: 2003 PrISO9650-1 Shanghai |
| Conforms to the following standard(s), regulation(s) and resolution(s): [Titles and/or number of the normative document(s)] Specified standards: 2003 PrISO9650-1 Shanghai MAI 2003 (Place and date) [Name and signature of authorized person C Audit C C C C C C C C C C C C C C C C C C C |
| Conforms to the following standard(s), regulation(s) and resolution(s): [Titles and/or number of the normative document(s)] Specified standards: 2003 PrISO9650-1 Shanghai [Place and date) [Name and signature of authorized person. August 1988 1988 1988 1988 1988 1988 1988 198 |
| Conforms to the following standard(s), regulation(s) and resolution(s): [Titles and/or number of the normative document(s)] Specified standards: 2003 PrISO9650-1 Shanghai [Name and signature of authorized person; August (Signature) [Name and signature of authorized person; August (Signature) FINAL ASSEMBLY N° 100 FRANCE TEL 190.32.25.51.76.30 |
| Conforms to the folicwing standard(s), regulation(s) and resolution(s): [Titles and/or number of the normative document(s)] Specified standards: 2003 PrISO9650-1 Shanghai [Place and date] [Name and signature of authorized person; Australia (Signature) [Signature] [Signat |
| Conforms to the following standard(s), regulation(s) and resolution(s): [Titles and/or number of the normative document(s)] Specified standards: 2003 PrISO9650-1 Shanghai [Name and signature of authorized person Caucha Guerra Caucha Gue |
| Conforms to the following standard(s), regulation(s) and resolution(s): [Titles and/or number of the normative document(s)] Specified standards: 2003 PrISO9650-1 Shanghai (Place and date) [Name and signature of authorized person; Aussian Characteristics of the Characteri |
| Conforms to the following standard(s), regulation(s) and resolution(s): [Titles and/or number of the normative document(s)] Specified standards: 2003 PrISO9650-1 Shanghai (Place and date) [Name and signature of authorized person; Aussian Characteristics of the Characteri |

Appendix 9.5 Liferaft Pressure Test Certificate.

| Certificate No. 10097 Ship THINGS Date Customer Address Raft Ser. No. Type Size Date Of Man. Last Su | | | | |
|--|---------------|--|--|--|
| Date Customer Address | | | | |
| Address | | | | |
| schools (1999) | | | | |
| Date Of Man Last Su | | | | |
| Dote Of Man | | | | |
| | rvey | | | |
| 0041 NHY-4 05/2005 | | | | |
| Pressure Test | | | | |
| Stretch Time Temp. Read | | | | |
| On Off On Off On Off On | Off | | | |
| 1000 11:00 17-5 17.8 14-3 | 13-9 | | | |
| 10:00 11:00 17.5 17.6 13.6 | 13.5 | | | |
| Pressure Relief Valve | | | | |
| Blow Off Reset | Reset | | | |
| Top Bottom Top Botto | m | | | |
| | | | | |
| 71 | | | | |
| Floor Stretch Time Temp. Read | Temp. Reading | | | |
| On Off On Off On Off On | Off | | | |
| | | | | |
| | | | | |
| | | | | |
| | | | | |
| Arch Non Return Valve | | | | |
| Time On Pass/Fail | | | | |
| | | | | |
| Time On Pass/Fail | | | | |
| Time Off Pass/Fail | - | | | |



Appendix 9.6 Liferaft Service Log.

| | 027 - 70502 | Signature et cachet de la Station Service SWAN-NET-GUNDRY CASTLETOWNBERE | Nom du vérificateur homologué DONAC | 8 | Constatations / Statements. Héparations / Servicing. Hemplacements / Papticonnents. Essais effectués / Tests carried or. en Station Servico / At the Service Chaparations / Bernatés. | Toute disparcition d'un poids de gaz égale ou supérieure à la plus petite des deux valeurs suivantes : 5% du poids du gaz ou 250 grammes, ou toute pression égale ou valeurs suivantes : 5% du poids du gaz ou 250 grammes, ou toute pression égale ou inférieure à 190 bars pour les bouteilles remplies d'azote, antante le templacement obligatione de la bouteille. Jet peut or more then the snaker d'interiolowing values: Il have le any toses of weight of the gas equal or rece then the snaker de ni 190 bays for nitrogentes. | OPERATIONS DE CONTROLE / CONTROL OPERATIONS 1 Polds de la bouteille vide étruipe 1 Polds de la bouteille vide étruipe 2 Polds de la charge de gual(CO ₂ +N ₂) Weight of the ges réunipe (CO ₂ +N ₂) Weight of the ges réunipe (CO ₂ +N ₂) 3 Polds théorique total (1)+(2) / Whole theoric weight (1)+(2); 7: 53 4 Polds de la bouteille pleine (constaté en cours de visite) 7: 59 Gross weight of the full optimite (during the control): 5 Différence (4)-(3) / Difference (4)-(3): 6 Pression de N ₂ / N ₄ pressure | AFFECTATION DU RADEAU / ASSIGNMENT OF THE RAFT Nom du naviro 'Nume of the slips: Nº d'immaticulation ('Anglesical number: Nom du proprietaire ('Owner's name: Textain XIII. COMPANICAL Nom du proprietaire ('Owner's name: Textain XIII. | Contrôle Périodique du |
|--|-------------|--|---|---|--|--|---|---|---|
| Transmission and the second se | | Vise de l'inspecteur de la navigation Seal of the navigation inspector: | Ac O pain ons | ber 1029.1 | YAC YAC YAC YAC YAC ON ON ON ON ON ON ON ON ON O | usupérieure à la plus petite des deux 50 grammes, ou toute pression égalle ou mpiles d'azote, entraîne le remplacement mpiles d'azote, entraîne le remplacement pur tre n'arour des resident de l'écoving values pe tren the smaller of the following values sur equal or less than 190 bays for n'irrogency: | SALUTIONS Bouttellie Bouttellie Common Common III. | COMMENT OF THE RAFT | 01/2010 |
| | | Service station's signature and seat: | Nom du vérificateur homologué Authorised controller's reme: | Rapport de contrôle nº / Contral raport number: | Constatations / Statements: Réparations / Servicing: Remplacements / Replacements: Essais effectués / Tests carried out: Choservations / Remarks: | Toute dépendition d'un poids de gaz égale ou supérieure à la plus petite des deux valeurs suivantes : 5% du poids du gaz ou 250 grammes, ou toute pression égale ou inidiatione à 190 bars pour les bouteilles remplés d'azote,entraine le remplacement obligation du la bouteille. Il timo is may bas or weight of the gas equal or more than the smaller of the following values: 5% of the weight of grue or 250 g. or for any pressure equal or less than 190 bars for nitrogen-oylinders, the replacement of the cylinder is computedry. | OPERATIONS DE CONTROLE / CONTROL OP 1 Poids de la bouteille vide équipe 1 Aux weight of the optipoed optimide: 2 Poids de la charge de gaz(CO ₂ +N ₂) 1 Weight of the gas charge (CO ₂ +N ₂) 2 Poids de la charge (CO ₂ +N ₂) 3 Poids thadrique total (1)+(2) / Whose theoric weight (1)+(2): 4 Poids de la bouteille pleine (constaté en cours de visite) 1 Cross weight of the full dylinder (during the control): 5 Différence (4)-(3) / Difference (4)-(3): 6 Pression de N ₄ / N ₄ pressure | AFFECTATION DU RADEAU / ASSIGNMENT Norn du navire / Name of the ship: N° d'immetriculation / Hegislered number: Norn du proprietaire / Owner's name: | Contrôle Périodique du Periodic Control of the |
| | | Seal of the navigation inspector: | Vise de l'inspecteur de la pavination | nber | out. d out. en Station Service ⁾ / At the Service Station: | gaz égale ou supérieure à la plus petite des deux du gaz ou 250 grammes, ou toute pression égale ou boutelles remplies d'azole, entraîne le rempliacement peut de la complies d'azole, entraîne le rempliacement peut de la complie de la compli | CONTROL OPERATIONS Cylinder number: to weight (1)H(2): coours de visite) | OF THE RAFT | |

Appendix 9.7 Liferaft Gas Cylinder Hydraulic Test Certificate.

SAFETY SERVICE AGENCY

Unit 52, Ledcom Industrial Estate, Bank Road, Larne, Co. Antrim BT40 3AW Telephone: (028) 2827 6609 Fax: (028) 2826 0648

CERTIFICATE OF HYDRAULIC TEST

CUSTOMER ORDER NO.

VERBAL

CERTIFICATE

1678

CUSTOMER ADDRESS

DELIVERY ADDRESS

SWAN NET GUNDRY DINISH ISLAND CASTLETOWNBERE CO. CORK IRELAND

LIFERAFT CYLINDERS

No.

| CYL. SERIAL NO. | D.O.M. | TEST PRESSURE | TYPE | TARE WEIGHT | GROSS WEIGHT | TEST DATE | RESULT |
|--|--------|------------------|---------|----------------|-----------------|--------------|--------|
| 154754 | 02/05 | 315 BAR | 3.04LTR | 5.232KG | 6.871KG | 30/07/10 | PASS |
| <x 191439<="" td=""><td>09/05</td><td>315 BAR</td><td>3.10LTR</td><td>5.946KG</td><td>7.590KG</td><td>30/07/10</td><td>PASS</td></x> | 09/05 | 315 BAR | 3.10LTR | 5.946KG | 7.590KG | 30/07/10 | PASS |
| 155719 | 02/05 | 315 BAR | 3.08LTR | 5.402KG | 7.045KG | 30/07/10 | PASS |
| 156091 | 02/05 | 315 BAR | 3.04LTR | 5.413KG | 7.053KG | 30/07/10 | PASS |
| 126384 | 06/04 | 315 BAR | 3.11LTR | 5.550KG | 6.842KG | 30/07/10 | PASS |
| 129545 | 07/04 | 315 BAR | 3.14LTR | 5.438KG | 6.732KG | 30/07/10 | PASS |
| . 151007 | 01/05 | 315 BAR | 3.12LTR | 5.542KG | 6.828KG | 30/07/10 | PASS |
| 156375 | 02/05 | 315 BAR | 3.06LTR | 5.307KG | 6.608KG | 30/07/10 | PASS |
| 190202 | 09/05 | 315 BAR | 3.06LTR | 5.878KG | 7.168KG | 30/07/10 | PASS |
| 190261 | 09/05 | 315 BAR | 3.04LTR | 6.014KG | 7.312KG | 30/07/10 | PASS |
| 355503 | 09/03 | 315 BAR | 4.00LTR | 6.953KG | 9.554KG | 30/07/10 | PASS |
| 350919 | 04/08 | 315 BAR | 4.22LTR | 6.764KG | 9.364KG | 30/07/10 | PASS |
| 172031 | 05/06 | 315 BAR | 5.00LTR | 7.811KG | 10.671KG | 30/07/10 | PASS |
| 230027 | 07/06 | 315 BAR | 5.17LTR | 7.906KG | 10.777KG | 30/07/10 | PASS |
| h | | | | | | | |
| | | | | | | | |
| 1 | | | | | | | |
| | , | | | | | | |
| | | | | | | | |
| | | | | | | 3 | |
| 1 | | | | | | | |
| | | | | | | | |
| | | | | | | | |
| | | | | | * | 1 | |
| | | | | | | | |
| | | | | | | 1 | |
| | 7 | | | | | | |
| 1 . | | | | | | | |
| · / | , | | | | | | |
| | 1 | | | | | | |
| 1. | | | | | | 4. | |
| 1 | | | | | | | |
| 1 . | | | | | , | | |

This is to certify that the above cylinders were hydraulically tested to the pressure specified, in accordance with BS EN 1802, BS EN 1803 or BS EN 1968 as appropriate, and were found to be satisfactory.

No. of Cylinders on this

Certificate

SSA 007 11/93

14

DATE 30-7-2010

SIGNED

QUALITY MANAGER



Appendix 9.8 Approved Liferaft Service Stations (Marine Notice No. 19 of 2010).



Marine Notice No. 19 of 2010

NOTICE TO ALL SHIPOWNERS, FISHING VESSEL OWNERS, AGENTS, SHIPMASTERS, SKIPPERS, FISHERMEN, YACHTSMEN AND SEAFARERS

Approved Liferaft Service Stations for SOLAS and MED Inflatable Liferafts

The Department of Transport wishes to remind shipowners, masters, skippers and yachtsmen of the need to have inflatable SOLAS and MED liferafts and hydrostatic release units (HRUs), where applicable, which form part of their vessels' life-saving appliances, regularly serviced at an approved service station. Such inflatable liferafts and hydrostatic release units (HRUs), except for disposable HRUs, are required to be serviced annually at service stations approved by the Minister for Transport.

An approved service station is one which has been formally appointed by the manufacturer of the approved equipment and which has been approved by the Minister for Transport. Listed below are the names and contact details of the currently approved service stations in Ireland:

 Atlantic Marine Supplies Ltd., Donegal Road,

Killybegs,
Co. Donegal.

Tel: 074-9731440 Fax: 074-9731699

Email: atlanticmarine@eircom.net

CH Marine Ltd.,

Nautic House, Marsh Road,

Skibbereen,

Co. Cork.

Tel: 028-23190

Fax: 028-22028

Email: sales@chmarine.com

3. G.R. Liferafts Ltd.,

Croaghlin, Killybegs,

Co. Donegal.

Tel: 074-9741760

Email: grliferafts@eircom.net

 Maritime Safety Ltd., Kilmore Quay, Co Wexford.

Tel: 053-9148781

Mob: 087-2529736

Email: maritimesafety@eircom.net

5. Solas Marine Services Ltd., Unit R, Crosbie's Yard,

> Tolka Quay Road, Dublin Port,

Dublin 1.

Tel: 01-8561320

Fax: 01-8561321

Email: info@solasmarine.net

Swan Net-Gundry Ltd.,

Dinish Island,

Castletownbere,

Co. Cork.

Tel: 027-70502

Fax: 027-70503

Marine Notice No. 10 of 2005 is hereby withdraw

Appendix 9.9 SOLAS B Equipment Pack List.

SOLAS B EQUIPMENT PACK



Contents:

Hand Pump

Paddles (2)

Spare Sea Anchor

Sponges (2)

Bailer (1 or 2 depending on raft capacity)

First Aid Kit

Signal Mirror

Repair Kit

Pressure Relief Valve Plugs

Whistle

Flashlight

Spare Flashlight Bulbs (2)

Flashlight Batteries (6)

Red Hand Flares (3)

Red Parachute Flares (2)

Orange Smoke Signals (1)

Anti Sea Sickness Tablets (6 per person)

Thermal Protective Aids (6-20 person- 2 / 25 person- 3)





Appendix 9.10 Liferaft after deflation.



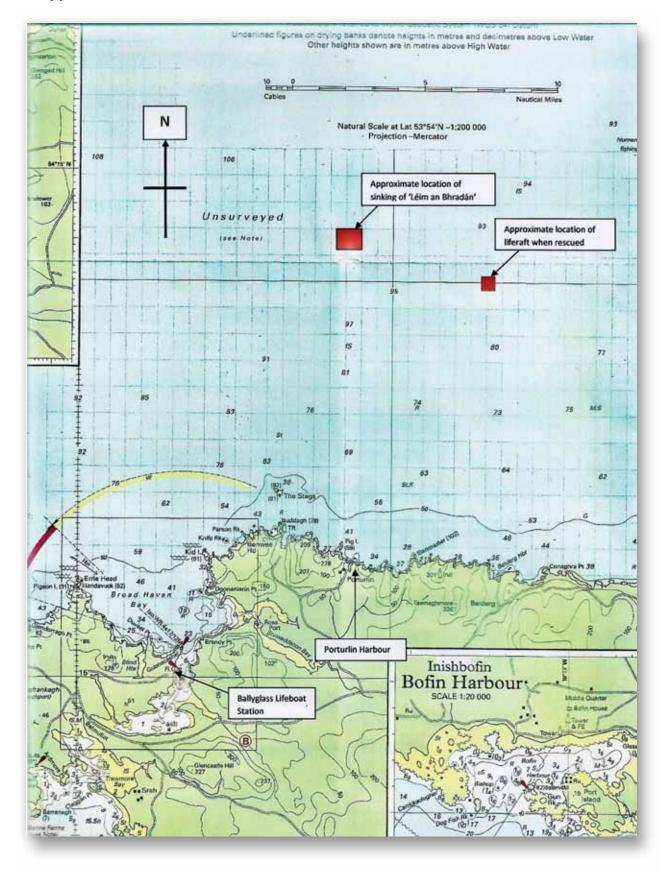
APPENDIX 9.11

Appendix 9.11 Liferaft as picked up by the Ballyglass Lifeboat





Appendix 9.12 Location Chart.



CORRESPONDENCE

10. CORRESPONDENCE RECEIVED

| | | PAGE |
|------|--|----------|
| 10.1 | Irish Coast Guard MCIB Response | 43 43 |
| 10.2 | Royal National Lifeboat Institution MCIB Response | 44 44 |
| 10.3 | An Garda Síochána MCIB Response | 45 45 |







10th May 2011.

Ms Eve Reddin Secretariat, Marine Casualty Investigation Board Leeson Lane Dublin 2.

Dear Eve,

Re: Draft report of the Investigation into the sinking of the fishing vessel 'Léim an Bhradán' on 30th October 2010.

The Irish Coast Guard is in agreement with the recommendations made in the report and advise that it is vital to notify IRCG as soon as any suspicions arise as to the fate of a craft.

Being placed on "alert stage" early allows for a response to be prepared, fishing vessels may also contact IRCG regularly and advise of their position. IRCG strongly advise the fitting of AIS to all craft regardless of size or use.

Yours sincerely

Elizabeth Smith Irish Coast Guard

Administration Office, Irish Coast Guard, Department of Transport, Leeson Lane, Dublin 2, Ireland.

Oifig Riaracháin, Garda Cósta na hÉireann, An Roinn Iompair, Lána Chill Mochargán, Baile Átha Cliath 2, Éire.

Tel: + 353 1 6783455 / 3427, Fax: + 353 1 6783459, email: admin@irishcoastguard.ie

1

MCIB RESPONSE

The Board notes the contents of this Correspondence.



Mr. John G O'Donnell B.L. Chairman Marine Casualty Investigation Board Leeson Lane Dublin2

11th May 2011

Sir,

Royal National Lifeboat Institution

Adminish the Lord Seyon GCB DBE DI Thattee: John Coyle Microsisi Charl Sepontor Real Bosonie

MAIN (Thinley) (and 2007/0077, ANALY (Lawe) and 2002/040 and 2004 (Enveryone) and Education

Former

RNLI Ireland

Airside, Swords, Co. Dublin

Telephone: (01) 8900460 Fax: (01) 8900458 www.lifeboats.ie

Inspector of Lifebouts: Martyn Smith

DRAFT REPORT INTO THE SINKING OF THE FISHING VESSEL "LÉIM AN BHRADÁN 30TH OCTOBER 2010

Reference: Your letter MCIB/193 dated 19th April 2011

Thank you for affording the RNLI the opportunity to comment on the draft report into the sinking of fishing vessel "Léim an Bhradán"

It goes without saying that the two crew are fortunate to have survived their ordeal, due in large part to their own efforts whilst aboard the liferaft.

The timely response of search and rescue agencies such at the RNLI relies heavily on the Coast Guard receiving the earliest possible indication of a vessel being in distress whether it be from those ashore who are aware of a vessels programme or from electronic aids such as EPIRB's. The latter not only indicate a distress situation but assist greatly in the location of those in distress. The RNLI certainly supports and recommends the use of float free, self activating EPIRB's.

Critical to the successful outcome of any distress situation is the existence aboard a vessel of the appropriate safety equipment, which is properly fitted and for which the crew have the appropriate training.

MI H

Yours faithfully

Martyn Smith

RNLI Divisional Inspector of Lifeboats

Ireland

The RNL\is the charity that saves lives at sea



MCIB RESPONSE

The Board notes the contents of this Correspondence.





An Garda Síochána

An Leas-Choimisinéara (Oibríochtaí) An Garda Síochána Ceanncheathrú na nGardaí Páire an Fhionn-Uisce Baile Atha Cliath 8

Tel. / Teileafon (01) 666 2057/8/9 Fax. / Facs (01) 666 2060 Please quote the following Ref. No.



Deputy Commissioner (Operations) An Garda Siochána Garda Headquarters Phoenix Park Dublín 8

Web Site; www.garda.ie

E-mail: commissioner_ops@garda.ie

OPS 79.13/10 MCIB/193

Mr. John O'Donnell, Marine Casualty Investigation Board, Lesson Lane, Dublin 2. AN GARDA 6 DOLÁNA DEPUTY COMMAS SIGNIERS OFFICE

1 6 MAY 2011

OPERATIONS GARDA HEADQUARTERS

Re: Draft Report of the sinking of the fishing vessel 'Léim an Bhradán' on 30th October 2010.

Dear Mr. O'Donnell,

I am directed by Deputy Commissioner, Operations, to refer to your letter of the 19th April 2011 to the Garda Commissioner in the above and to advise that An Garda Siochana is in agreement with its findings and conclusion.

Local Garda management have noted that no formal arrangements were in place where the crew of the vessel would check in with persons onshore. Perhaps, this is a matter which the Marine Safety Authorities may be in a position to pursue to facilitate the monitoring of vessels at sea.

Yours sincerely,

Frank Walsh Superintendent for Deputy Commissioner

May, 2011

dord Imscrudu Tasimi Muit

Mission Statement / Ráiteas Misin ;

Working with Communities to Protect and Serve / Ag obair le Pobail chun iad a chosaint agus chun freastál orthu

MCIB RESPONSE

The Board notes the contents of this Correspondence.

NOTES







NOTES

